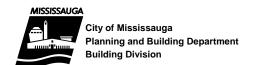
City of Mississauga Planning and Building Department Building Division

Building Report - Detail September, 2013

NEW DWELLING UNITS

MONTH	SINGLE	SEMI	ROW DWELLING	APARTMENT	BASEMENT	OTHER
SEP	14	0	1@ 4	0	0	0
SUB TOTAL	14	0	4	0	0	0
YTD TOTAL	100	4	117	875	1	3

Page #: 6 Run Date: 21 OCT 2013



ROW DWELLINGS

PERMIT NO	OWNER	LOCATION	BLDG NO	UNIT NO	VALUE (\$1,000)	UNITS DESCRIPTION
12 2722	1865789 ONTARIO INC	817 MILLWORKS CRES			1,362	4 STREET ROW DWELLING
				TOTALS:	\$1,362	4

Page #: 7 Run Date: 21 OCT 2013




APARTMENTS

PERMIT NO OWNER LOCATION UNIT NO VALUE (\$1,000) UNITS DESCRIPTION

No Apartment Permits issued in SEP 2013

Page #: 8 Run Date: 21 OCT 2013



INDUSTRIAL BUILDINGS (NEW AND ADDITIONS)

PERMIT NO	OWNER	LOCATION	BLDG NO	VALUE (\$1,000)	BLDG SIZE (sq. m)	LOT SIZE (sq. m) DESCRIPTION
12 2543	FAIRDEAL INVESTMENT CORP	445 ANNAGEM BLVD		520	356	9,909 OFFICE EXPANSION INTO WAREHOUSE AREA, NEW MEZZANINE AND INTERIOR ALTS TO MANUFACTURING FACILITY
13 4527	Private Individual Data protected by Privacy Act	5960 ATLANTIC DR		60	25	2,315 INTERIOR ALTERATIONS & MEZZANINE EXPANSION to 2ND. STOREY
			TOTALS:	\$580	381	12,224

MISCELLANEOUS INDUSTRIAL - VALUE >= \$250,000

PERMIT NO	OWNER	LOCATION	BLDG NO	UNIT NO	VALUE (\$1,000)	DESCRIPTION
13 5063	PIRET (SKYMARK SATELLITE) HOLDINGS INC	5055 SATELLITE DR		6	914	BUSINESS OFFICE - INTERIOR ALTERATIONS SKETCHERS
13 5342	ORLANDO CORP	6150 MCLAUGHLIN RD		2-3	377	WAREHOUSE & DISTRIBUTION FACILITY - INTERIOR ALTERATIONS TRICAN TIRE DISTRIBUTORS INC
13 5620	PIRET (SKYMARK SATELLITE) HOLDINGS INC	5055 SATELLITE DR		1-2	2,424	INTERIOR ALTERATIONS - CONGRA FOODS CANADA INC - C/R 99-C1706 (EXIST OFFICE USE)
13 5954	ORLANDO CORP	3110 AMERICAN DR		1-2 FLR (PART)	402	INTERIOR ALTERATIONS - IRIS POWER
-			TOTALS:		\$4,117	

Run Date: 21 OCT 2013 Page #:



COMMERCIAL BUILDINGS (NEW AND ADDITIONS)

PERMIT NO	OWNER	LOCATION	BLDG NO	UNIT NO	VALUE (\$1,000)	BLDG SIZE (sq.m)	LOT SIZE (sq.m)	DESCRIPTION
13 4645 FTR	SKYMARK SQUARE LANDS INC / HOOPP REALTY INC.	5019 SPECTRUM WAY	А	BLDG 'A'	1,453	932	82,236	NEW - (1) STOREY SHELL RESTAURANT BUILDING - FOUNDATION TO ROOF
13 4646 FTR	SKYMARK SQUARE LANDS INC / HOOPP REALTY INC.	5023 SPECTRUM WAY	В	BLDG 'B'	1,440	923	82,236	NEW - (1) STOREY SHELL RESTAURANT BUILDING - FOUNDATION TO ROOF
13 4647 FTR	SKYMARK SQUARE LANDS INC / HOOPP REALTY INC.	5027 SPECTRUM WAY	С	BLDG 'C'	1,198	768	82,236	NEW - (1) STOREY SHELL RESTAURANT BUILDING - FOUNDATION TO ROOF
13 4648 FTR	SKYMARK SQUARE LANDS INC / HOOPP REALTY INC.	5030 SATELLITE DR	D	BLDG 'D'	2,163	1,387	82,236	NEW - (1) STOREY SHELL RESTAURANT BUILDING - FOUNDATION TO ROOF
13 4649 FTR	SKYMARK SQUARE LANDS INC / HOOPP REALTY INC.	5036 SATELLITE DR	Е	BLDG 'E'	1,154	740	82,236	NEW - (1) STOREY SHELL RESTAURANT BUILDING - FOUNDATION TO ROOF
13 4651 FTR	SKYMARK SQUARE LANDS INC / HOOPP REALTY INC.	5042 SATELLITE DR	F	BLDG 'F'	1,438	922	82,236	NEW - (1) STOREY SHELL RESTAURANT BUILDING - FOUNDATION TO ROOF
13 5529	CALLOWAY REIT (WEST GATE) INC / WC 401 DEVELOPMENTS LTD	3017 ARGENTIA RD	U		1,315	963	209,757	NEW - COMMERCIAL SHELL BUILDING - LCBO STORE
			TOTALS:		\$10,161	6,634	703,172	

MISCELLANEOUS COMMERCIAL - VALUE >= \$250,000

PERMIT NO	OWNER	LOCATION	BLDG NO	UNIT NO	VALUE (\$1,000) DESCRIPTION
13 4053 VAR	1500 DUNDAS EAST HOLDINGS INC	1570 DUNDAS ST E	В		260 (5) FASCIA SIGNS - COSTCO WAREHOUSE - VARIANCE
13 4168	OMERS REALTY MANAGEMENT CORP	100 CITY CENTRE DR		1-113 & 1-114	4,331 INTERIOR ALTERATIONS - THE BAY - C/R 12-3001
13 4538	OPB (EMTC) INC	5100 ERIN MILLS PKY			6,335 INTERIOR ALTERATIONS - TARGET STORE - C/R 13-4538 R1 (ALTERNATIVE-SOLUTION)
13 4654	DENDRITE INC	1575 CLARKSON RD N		1	731 INTERIOR ALTERATIONS - KINDERKIDS INTERNATIONAL - ***** REISSUED OCT 16/2013 - CHANGE OF CONTRACTOR ****
13 5066	OMERS REALTY MANAGEMENT CORP	100 CITY CENTRE DR		2-146	366 INTERIOR ALTERATIONS - ADMI INC - C/R 08-C9177
13 5233	ORLANDO CORPORATION	5975 MAVIS RD			580 INTERIOR ALTERATIONS - TANDOORI FLAME - C/R 97-4623
13 5800	LORD REALTY HOLDINGS LTD / POLARIS REALTY	5450 EXPLORER DR		300, 400	532 INTERIOR ALTERATIONS - THOMAS COOK - C/R 00-3409
13 5801	MATHESON CANCROSS INC	135 MATHESON BLVD W	2	200	492 INTERIOR ALTERATIONS - EXPAND INTO UNIT 203 -CONSOLIDATE AS UNIT 200, BCD TAVEL

Page #: 10 Run Date: 21 OCT 2013



PERMIT NO	OWNER	LOCATION	BLDG NO	UNIT NO	VALUE (\$1,000)	DESCRIPTION
13 5846	IVANHOE CAMBRIDGE INC	1250 SOUTH SERVICE RD		118A	268	RETAIL SALES - INTERIOR ALTERAITONS CARTERS/OSHKOSH
13 5871	SUNLIFE ASSURANCE CO / COLLIERS MACAULAY NICOLLS INC	4 ROBERT SPECK PKY		7TH - 9TH FLOOR	2,639	INTERIOR ALTERATIONS - FOX CONTRACTING LTD
13 5937	GLEN ERIN COMMONS LTD	3476 GLEN ERIN DR			490	NEW RAMP, NEW ROOFTOP UNIT, INTERIOR & EXTERIOR ALTERATIONS
		TOTALS	:		\$17,024	ı

Page #: 11 Run Date: 21 OCT 2013



PUBLIC / INSTITUTIONAL (NEW AND ADDITIONS)

PERMIT NO OWNER LOCATION BLDG NO VALUE (\$1,000) BLDG SIZE (sq.m) LOT SIZE (sq.m) DESCRIPTION

No Public / Institutional Permits issued in SEP 2013

MISCELLANEOUS PUBLIC / INSTITUTIONAL - VALUE >= \$250,000

PERMIT NO OWNER LOCATION BLDG NO UNIT NO VALUE (\$1,000) DESCRIPTION

No Public / Institutional Permits (value >= \$250,000) issued in SEP 2013

Page #: 12 Run Date: 21 OCT 2013



CHURCH (NEW AND ADDITIONS)

PERMIT NO OWNER LOCATION BLDG NO VALUE (\$1,000) BLDG SIZE (sq.m) LOT SIZE (sq.m) DESCRIPTION

No Church Permits issued in SEP 2013

MISCELLANEOUS CHURCH - VALUE >= \$250,000

PERMIT NO OWNER LOCATION BLDG NO UNIT NO VALUE (\$1,000) DESCRIPTION

No Church Permits (value >= \$250,000) issued in SEP 2013

Page #: 13 Run Date: 21 OCT 2013



SCHOOL (NEW AND ADDITIONS)

PERMIT NO	OWNER	LOCATION	BLDG NO	VALUE (\$1,000)	BLDG SIZE (sq.m)	LOT SIZE (sq.m) DESCRIPTION
13 4489 FDN	TORONTO UNIVERSITY	3359 MISSISSAUGA RD		8,788	4,383	897,544 ADD/ALT - 3 STOREY ADD & INTERIOR ALTERATIONS, UTM MISSISSAUGA - INNOVATION CENTRE - FOUNDATION ONLY
			TOTALS:	\$8,788	4,383	897,544

MISCELLANEOUS SCHOOL - VALUE >= \$250,000

PERMIT NO OWNER LOCATION BLDG NO UNIT NO VALUE (\$1,000) DESCRIPTION

No School Permits (value >= \$250,000) issued in SEP 2013

Page #: 14 Run Date: 21 OCT 2013



GOVERNMENT (NEW AND ADDITIONS)

PERMIT NO OWNER LOCATION BLDG NO VALUE (\$1,000) BLDG SIZE (sq.m) LOT SIZE (sq.m) DESCRIPTION


No Government Permits issued in SEP 2013

MISCELLANEOUS GOVERNMENT - VALUE >= \$250,000

PERMIT NO OWNER LOCATION BLDG NO UNIT NO VALUE (\$1,000) DESCRIPTION

No Government Permits (value >= \$250,000) issued in SEP 2013

Page #: 15 Run Date: 21 OCT 2013



CITY (NEW AND ADDITIONS)

PERMIT NO	OWNER	LOCATION	BLDG NO	VALUE (\$1,000)	BLDG SIZE (sq.m)	LOT SIZE (sq.m) DESCRIPTION
13 5201	CITY OF MISSISSAUGA	5800 RIVER GROVE AVE		3,300	34	77,385 INTERIOR ALTERATIONS, NEW PARTIAL ROOF(SKYLIGHT) AND NEW VESTIBULE
		тот	ALS:	\$3,300	34	77,385

MISCELLANEOUS CITY - VALUE >= \$250,000

PERMIT NO OWNER LOCATION BLDG NO UNIT NO VALUE (\$1,000) DESCRIPTION

No City Permits (value >= \$250,000) issued in SEP 2013

Page #: 16 Run Date: 21 OCT 2013